Exploring Fern Ridge Lake by Canoe or Kayak

Horst Lueck

canoe@freeshell.org http://canoe.freeshell.org

2012-04-10 Fern Ridge Library

http://canoe.freeshell.org/guides/FRL-HL-2012.pdf

Thanks to LibreOffice Presenter/Impress

3-part Presentation

- 1) Hands-on part with real gear
- 2) Launch Sites, Forecast (precipitation, wind), sunset/moon rise; specific routes
- 3) Slide show of trips

Boats and Gear

(hands-on part, selected aspects only)

Safety first!

- Life vest (PFD) -- wear it!
- Whistle, head light if boating at dusk (to see and to be seen)
- Floatation for your boat (in case you capsize)
- Transportation: "V" straps in front and back, in addition to roof rack straps
- Don't drink
- Bring water, sun screen, hat/visor, mosquito repellent, spare dry cloth
- Dry bags, water-proof camera/electronics container, TP

Boats

What should I buy? - can I use my old...(fill in)...?

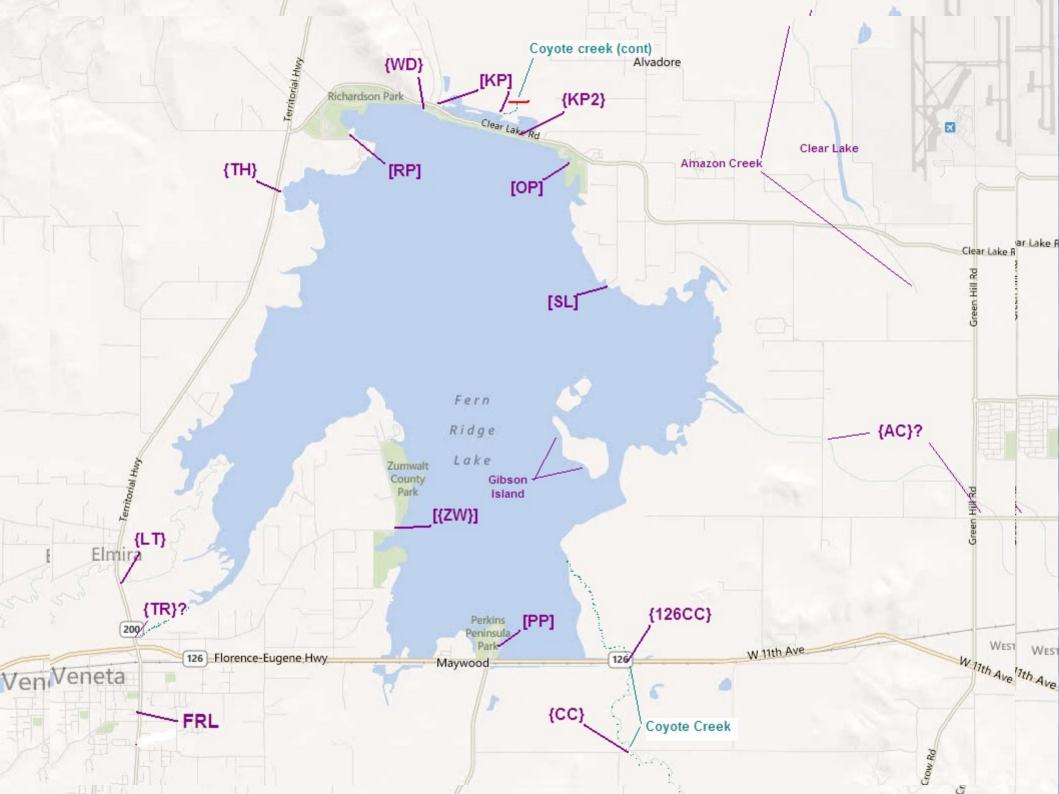
Overview

- Kayaks: sea kayak, hard shell
- Canoes (solo/tandem, river/flat-water)
- Sit-on-tops, inexpressive plastic boats
- Inflatable Kayaks (IK)
- Invasive Species permit required for boats 10 ft or longer
- Kind of boat should match area paddled, weather conditions (wind), and other boats in group

Launch Sites

Things to consider:

- Fee/permit required ?
- Locked by gate (seasonal/after dusk)
- Safety of parked cars (never display anything of value)
- Charm of site, background noise, power boats (strong wakes)
- Mosquito density (woody, less wind-exposed areas)
- Low water: unreachable, or muddy



Launch Sites [with gate]

- Orchard Point [OP]
- Shore Lane [SL] no-fee
- Perkins Peninsula [PP]
- Zumwalt [{ZW}] (no-fee launch access outside of gate)
- Richardson Park [RP]
- Kirk Pond [KP] / (no-fee parking possible outside of gate)

Launch Sites {without gate}

- Kirk Pond {KP2}
- Hwy-126/Coyote Creek {126CC} near Railroad Bridge
- Coyote Creek {CC}, Cantrell Rd, nice site with picnic table, remote-unwatched, mosquitoes
- Territorial Hwy / Long Tom River {LT}, semi-official, dog walkers, bird watchers, mosquitoes
- West of Dam {WD} parking sign: "Cars with Trailers only"
- (Amazon Creek Diversion Channel {AC}? -- not yet explored)
- (Territorial Hwy, near Hwy-126 {TR}? -- not yet explored)
- Territorial Hwy, {TH} suggested by audience at presentation; roadside parking

Planning: weather, sunset, moon rise

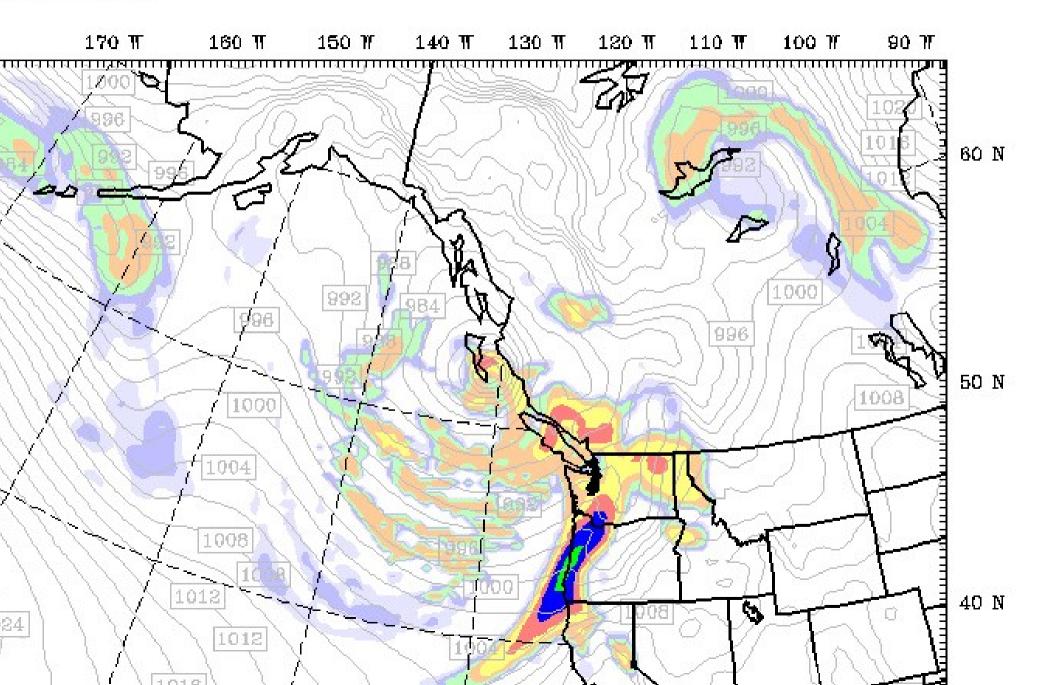
Getting more out of resources: Understanding patterns and looking for evolving trends

- Precipitation
- Wind
- Cloud cover (full moon paddles, photography)
- Temperature
- River flow and reservoir levels
- Sunset and moon rise

36km Domain

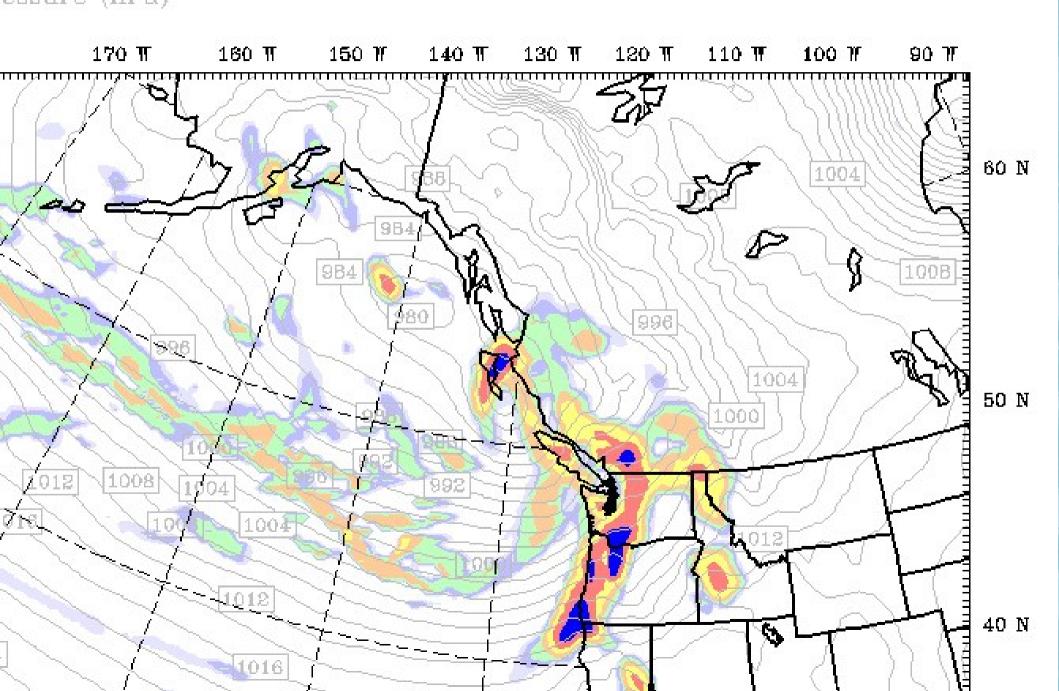
Valid: 03 UTC Tue 13 Mar 12 (20 PDT Mon 12 Mar 12)
in past 3 hrs (.01in)

in past 3 hrs (.01in) essure (hPa)

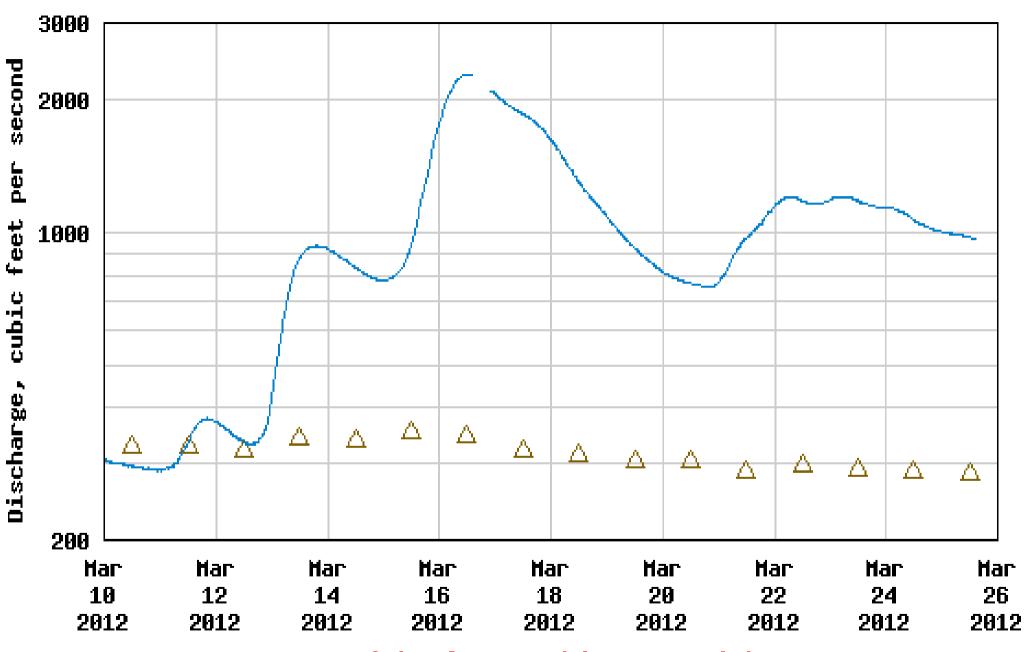


36km Domain

Valid: 18 UTC Thu 15 Mar 12 (11 PDT Thu 15 Mar 12) in past 3 hrs (.01in) essure (hPa)

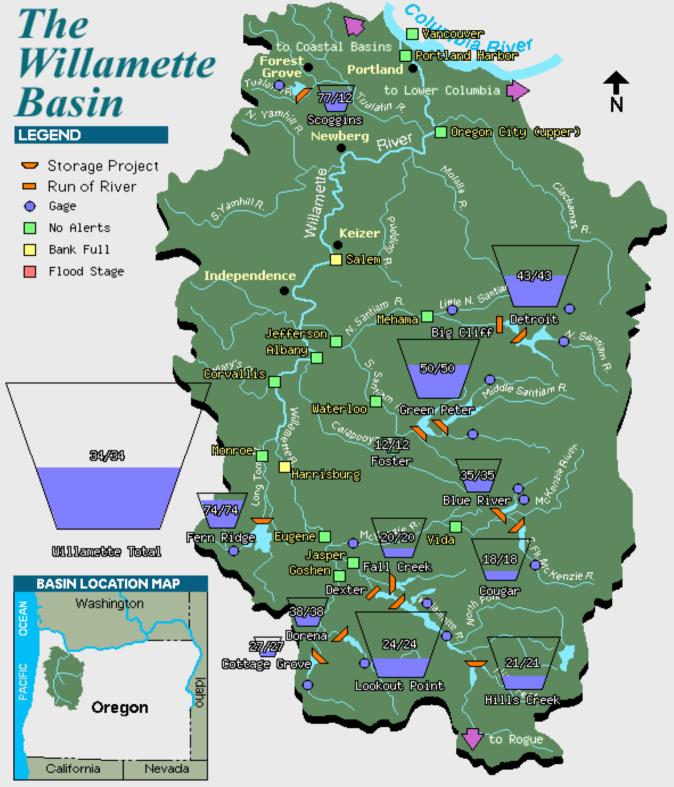


USGS 14166500 LONG TOM RIVER NEAR NOTI, OR



---- Provisional Data Subject to Revision ----

△ Median daily statistic (76 years) —— Discharge



Teacup Diagram

(only relevant at early or late season)

Willamette Basin average and individual Reservoirs

Snapshot Jan. 24, 2012

(after storm Jan. 17++, 6000 cfs @ Noti : teacup up from from 23% to 74% in 5 days)

Normally, the numbers show percentage ratio:

Current / +/- deviation from median

(for unknown reason +/deviation was missing at day of
capture)

Previous slides show storms on Mar 12 and 15, resulting in peak flows on Long Tom River @Noti

- Overview. From there select 3-hour precipitation LOOP: http://www.atmos.washington.edu/mm5rt/extendedgfsinit.html
- USGS flow data for Noti
- http://waterdata.usgs.gov/or/nwis/uv/?site_no=14166500
- Reservoir level:

http://www.nwd-wc.usace.army.mil/nwp/teacup/willamette/

Animated maps, precipitation, clouds, wind/temperature

 Look at maps and animations early and often to establish comfort level with prediction

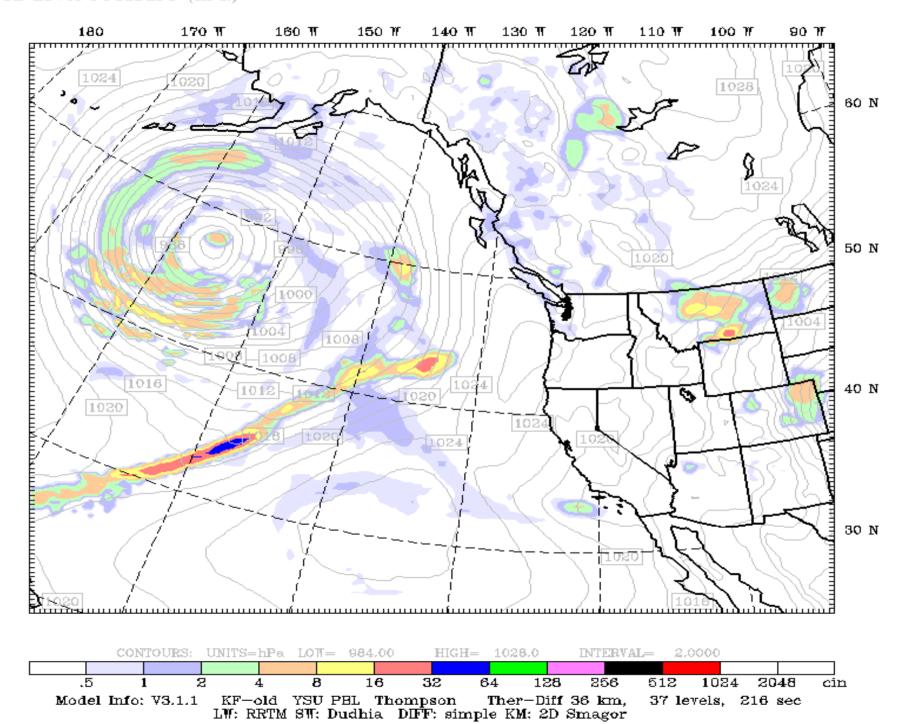
http://www.atmos.washington.edu/mm5rt/extendedgfsinit.html

UW WRF-GFS 36km Domain

Fest: 126 h

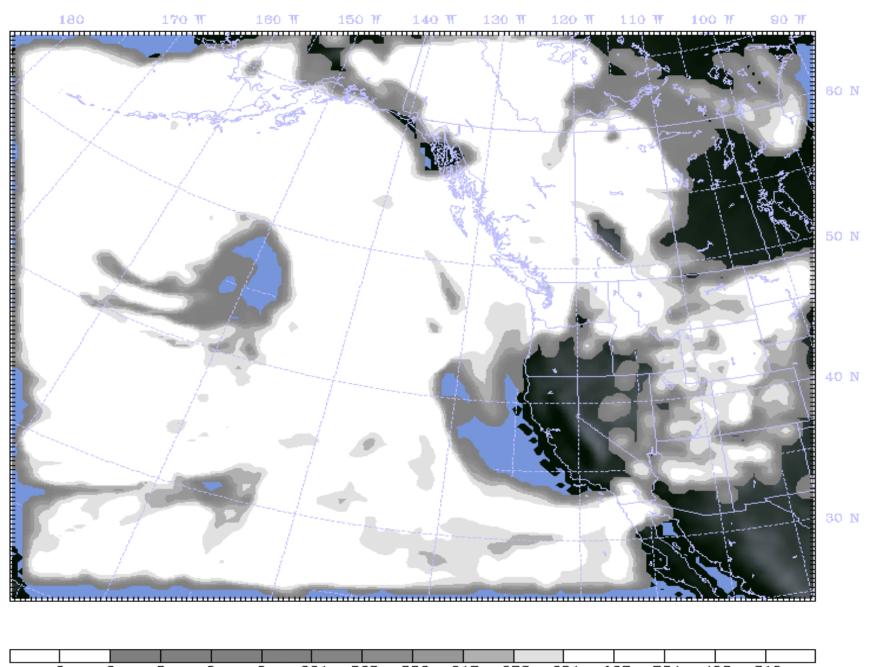
Init: 12 UTC Mon 09 Apr 12 Valid: 18 UTC Sat 14 Apr 12 (11 PDT Sat 14 Apr 12)

Total Precip in past 3 hrs (.01in) Sea Level Pressure (hPa)



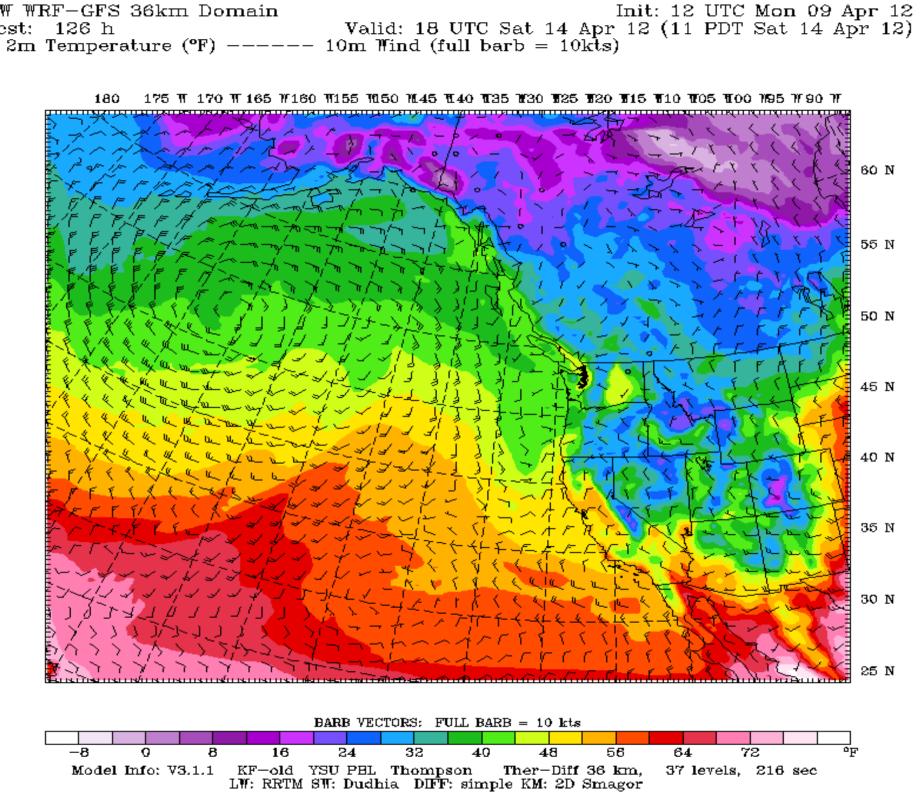
UW WRF-GFS 36km Domain

Init: 12 UTC Mon 09 Apr 12 rest: 129 h Valid: 21 UTC Sat 14 Apr 12 (14 PDT Sat 14 Apr 12) Column-integrated cloud water (mm) + Model terrain Fest: 129 h



UW WRF-GFS 36km Domain

Fest: 126 h



Full Moon Paddles

- One to two days before the "full moon" are the best:
 The moon rises while sun is setting, and return paddle can be done at moon light
- Look for daytime of "full moon", not just date
- http://www.sunrisesunset.com/usa/Oregon.asp

Part 3: Slide Show

Unpublished photos and slides from

- http://canoe.freeshell.org/slideshows/FernRidge_CoyoteCreek/
- http://canoe.freeshell.org/slideshows/LongTom/

Specifically:

- http://canoe.freeshell.org/slideshows/FernRidge_CoyoteCreek/FernRidge_mar2008/
- http://canoe.freeshell.org/slideshows/FernRidge_CoyoteCreek/FernRidge_aug2008/
- http://canoe.freeshell.org/slideshows/FernRidge_CoyoteCreek/FernRidge_feb2010/
- http://canoe.freeshell.org/slideshows/FernRidge_CoyoteCreek/July2010_mooning/
- http://canoe.freeshell.org/slideshows/LongTom/LongTom_OCF/
- http://canoe.freeshell.org/slideshows/LongTom/LongTom_to-Ferguson_nov2010/
- http://canoe.freeshell.org/slideshows/LongTom/Territorial-to-dam/

References

Fern Ridge, general:

http://www.fernridgelibrary.org/

http://en.wikipedia.org/wiki/Fern_Ridge_Reservoir

http://corpslakes.usace.army.mil/visitors/projects.cfm?Id=G205830

http://www.lanecountyhistoricalsociety.org

Weather, river flow, teacup diagram:

- Extended GFS-Initialized Pacific Northwest WRF Weather Forecasts http://www.atmos.washington.edu/mm5rt/extendedgfsinit.html
- USGS for Oregon -- select river, station, date range, output format http://waterdata.usgs.gov/or/nwis/current?type=flow
- WKCC, Pat Welch, for Oregon http://levels.wkcc.org/?P=Oregon.html
- Teacup: U.S. Army Corps of Engineers' Portland District http://www.nwd-wc.usace.army.mil/nwp/teacup/willamette/

References, cont.

Sunset/moon rise for Oregon:

http://www.sunrisesunset.com/usa/Oregon.asp

Audobon Society:

http://audubonportland.org/local-birding/iba/iba-map/fernridge http://iba.audubon.org/iba/profileReport.do?siteId=2484

Local Paddling Supply:

 Oregon Paddle Sports (OPS), West-Eugene; sales, advise, rental http://www.oregonpaddlesports.com/

For paddling organizations and more references go to:

http://canoe.freeshell.org/ccc_links.shtml